# Sustainable Fisheries Strategy 2017-2027

# Queensland Sea Cucumber Fishery (East Coast) Scoping Study

August 2021



This publication has been compiled by Fisheries Queensland, Department of Agriculture and Fisheries

Enquiries and feedback regarding this document can be made as follows:

Email: info@daf.qld.gov.au

Telephone: 13 25 23 (Queensland callers only) (07) 3404 6999 (outside Queensland)

Monday, Tuesday, Wednesday and Friday: 8 am to 5 pm, Thursday: 9 am to 5 pm

Post: Department of Agriculture and Fisheries GPO Box 46 BRISBANE QLD 4001 AUSTRALIA Website: daf.qld.gov.au



#### Interpreter statement

The Queensland Government is committed to providing accessible services to Queenslanders from all culturally and linguistically diverse backgrounds. If you need an interpreter to help you understand this document, call **13 25 23** or visit **daf.qld.gov.au** and search for 'interpreter'.

© State of Queensland, 2021.

The Queensland Government supports and encourages the dissemination and exchange of its information. The copyright in this publication is licensed under a Creative Commons Attribution 4.0 International (CC BY 4.0) licence.

Under this licence you are free, without having to seek our permission, to use this publication in accordance with the licence terms.



You must keep intact the copyright notice and attribute the State of Queensland as the source of the publication.

Note: Some content in this publication may have different licence terms as indicated.

For more information on this licence, visit creativecommons.org/licenses/by/4.0.

The information contained herein is subject to change without notice. The Queensland Government shall not be liable for technical or other errors or omissions contained herein. The reader/user accepts all risks and responsibility for losses, damages, costs and other consequences resulting directly or indirectly from using this information.

## **Table of Contents**

| Tabl | e of Tablesiv                                      |
|------|--|
| Tabl | e of Figuresv                                      |
| Sum  | mary (as of August 2021)vi                         |
| 1    | Overview1  |
| 1.1  | Commercial fishery1                                |
| 1.2  | Non-commercial Fishing1                            |
| 2    | Legislation & Advisory Bodies2                     |
| 3    | Management2  |
| 3.1  | General Restrictions                               |
| 3.2  | Memorandum of Understanding (MoU)                  |
| 3.3  | Performance Measurement System (PMS)6              |
| 3.4  | Harvest Strategy                                   |
| 4    | Assessment History8                                |
| 5    | Licence & Symbol Summary9                          |
| 5.1  | Commercial fishing authorities / fishery symbols9  |
| 5.2  | Trends in commercial fishing authorities           |
| 6    | Catch & Effort11                                   |
| 6.1  | Data Collection                                    |
| 6.2  | Effort   |
| 6.3  | Catch  |
| 6.4  | Bycatch including Species of Conservation Interest |
| 7    | References   |
| 8    | Appendices17                                       |

### Table of Tables

 Table 1. Rotational Harvest Arrangement (RHA) annual zone allocation, including for Ashmore (AS) and Boot (Boot) Reefs.

 4

 Table 2. Minimum size limits for target sea cucumber species in the Queensland Sea Cucumber Fishery MOU.

 6

 Table 3. Catch triggers listed in the Performance Measurement System (PMS).

#### **Table of Figures**

# Summary (as of August 2021)

| Feature                    | Details   |
|----------------------------|---|
| Species targeted           | Commercial – burrowing blackfish (Actinopyga spinea), white teatfish (Holothuria fuscogilva), black teatfish (Holothuria whitmaei), prickly redfish (Thelenota ananas), curryfish (Stichopus herrmanni, Stichopus vastus), blackfish (Actinopyga palauensis)  |
| Fisheries symbols          | B1 – Queensland Sea Cucumber Fishery (east coast) (formerly Bêche-de-mer<br>Fishery)  |
| Fisheries Legislation      | From 1 September 2019: Fisheries Act 1994 and subordinate legislation   |
| Working Group              | Sea Cucumber Fishery Working Group  |
| Harvest Strategy           | Draft under development. Harvest strategy updates available at:<br><u>https://www.daf.qld.gov.au/business-priorities/fisheries/sustainable/harvest-</u><br><u>strategy</u> .  |
| Gear                       | <ul> <li>The following apparatus are currently permitted for use within the Queensland Sea Cucumber Fishery:</li> <li><i>Commercial</i> <ul> <li>Hand collection using approved underwater breathing apparatus – hookah, SCUBA or free dive</li> </ul> </li> <li><i>Recreational</i> <ul> <li>Hand collection only (excluding hookah/SCUBA)</li> </ul> </li> <li>A full description of the types of apparatus prescribed for each fishery symbol can be found in the Fisheries (General) Regulation 2019, Fisheries (Commercial Fisheries) Regulation 2019, and Fisheries Declaration 2019</li> </ul> |
| Main management<br>methods | Commercial         • Size limits         • Limited entry/access         • Species-specific ITQs for black teatfish and white teatfish         • Combined ITQ for other species         • Spatial closures         • Vessel and tender restrictions         • Rotational Harvest Arrangement (RHA)         • Burrowing Blackfish Zones (BFZ)         Recreational         • Possession limits (5)         • Closed waters south of Bowen and in the Gulf of Carpentaria         • Gear restrictions (no take by SCUBA)         • No take species (Black and White Teatfish)                            |
| Quota                      | White teatfish TACC: 53t<br>Black teatfish TACC: 30t  |

| Feature                        | Details  |
|--------------------------------|--|
|                                | Basket quota (all sea cucumbers): 308t including up to 225t of burrowing blackfish from Lizard Island (120t), Bunker Reef (60), and Gould Reef (45t) |
| Fishing Season                 | 1 July – 30 June   |
| Commercial Fishery<br>licences | B1 – 18 licences   |
| Total annual harvest by        | Commercial: 391t (TACC)  |
| sectors                        | Recreational: Unknown but considered to be marginal  |
|                                | Charter: Unknown but considered to be marginal   |
|                                | Harvest by Aboriginal and Torres Strait Island peoples: Unknown  |
| GVP                            | \$4,691,469 (2009)   |
| Stock Status                   | White teatfish (Holothuria fuscogilva) listed as 'Sustainable' by SAFS 2020  |
|                                | Burrowing blackfish (Actinopyga spinea) listed as 'Sustainable' by SAFS 2020   |
| Accreditation under the        | Part 13: Accredited (expires 30 September 2021)  |
| EPBC Act (Part 13 & 13A)       | Part 13A: Accredited (expires 30 September 2021)   |

#### 1 Overview

#### 1.1 Commercial fishery

The Queensland Sea Cucumber Fishery (QSCF) is a hand collection fishery that operates in Queensland and Commonwealth waters from Cape York to Tin Can Bay, including parts of the Great Barrier Reef Marine Protected Area (GBRMPA). The commercial QSCF has an estimated Gross Value of Production of \$4,691,469 (2009 data) and a large proportion of the retained product is exported for sale.

A multi-species fishery, operators primarily target burrowing blackfish (*Actinopyga spinea*), prickly redfish (*Thelenota ananas*), white teatfish (*Holothuria fuscogilva*), and curryfish (*Stichopus herrmanni* and *Stichopus vastus*). Black teatfish (*Holothuria whitmaei*) are also retained in this fishery and the species makes up a notable proportion of the pre-2000 QSCF catch. In 1999, sustainability concerns led to the Total Allowable Commercial Catch (TACC) limit for black teatfish being set at 0t, effectively making it a no-take species. However, population surveys in 2016 demonstrated that the health of regional black teatfish stocks had improved to levels suitable for harvest. This led to a precautionary 30t TACC limit being established for black teatfish in 2019/20 and the recommencement of fishing for this species.

In order to access the QSCF operators must hold a B1 fishery symbol. This symbol governs the area where an operator can fish and the types of apparatus permitted for use. Under the B1 symbol, fishing operations are restricted to waters east of longitude 142°31'49"E between latitude 10°41'S and 26°S, parallel to Tin Can Bay (Appendix A). Of this fishing area, approximately 37 per cent is permanently closed to fishing and a significant part of the prescribed fishing area is not accessed due to diver safety limits *i.e.* deep-water environments. The B1 symbol operates under conditions that limit the number of operators permitted to collect sea cucumbers, imposes vessel restrictions, and defines catch limits at a whole-of-fishery and species-specific level. These conditions are supplemented by additional management restrictions that are imposed through an extensive, industry-based Memorandum of Understanding (see Section 3).

Note—A well-established sea cucumber fishery exists in the Torres Strait: The Torres Strait Beche-De-Mer-Fishery. The Torres Strait Beche-De-Mer Fishery has a prominent commercial fishing sector and traditional/subsistence fishing sector. This fishery operates in Commonwealth waters and comes under the governance of the Australian Government. Accordingly, fishing activities in the Torres Strait Beche-De-Mer Fishery will not be reviewed as part of this scoping study or assessed in subsequent Ecological Risk Assessments.

#### 1.2 Non-commercial Fishing

While the take of sea cucumber is permitted in the recreational and charter fishing sectors, noncommercial take is restricted to waters north of Bowen. Harvest rates in these sectors are controlled through in-possession limits (5), spatial closures, and gear restrictions prohibiting the use of breathing apparatus such as SCUBA or hookah. Due to concerns over the vulnerability of several species, white and black teatfish remain no-take species in both the recreational and charter fishing sectors.

In addition to the recreational and charter fishing sectors, species retained in the QSCF will be harvested by Aboriginal and Torres Strait Islander peoples. Catch and effort in this fishing sector

remains the least understood. However, DAF anticipates that this sector has comparatively low levels of effort with fishing activities more aligned with the recreational and charter fishing sectors.

Information on catch and effort data for the recreational and charter fishing sectors has been made available through QFish; Queensland's publicly accessible data mining site (<u>http://qfish.fisheries.qld.gov.au/</u>). Additional information on recreational catch compositions can also be found through the *Queensland Statewide Recreational Fishing Survey* (<u>https://www.daf.qld.gov.au/business-priorities/fisheries/monitoring-research/monitoring-reporting/recreational-fishing/statewide-recreational-fishing-surveys</u>)

#### 2 Legislation & Advisory Bodies

The QSCF is managed in accordance with the broader objectives of the *Fisheries Act 1994*, and subordinate legislation including the *Fisheries (General) Regulation 2019, Fisheries (Commercial Fisheries) Regulation 2019,* and *Fisheries Declaration 2019.* This report was prepared prior to the implementation of a harvest strategy, scheduled for implementation in September 2021 as part of the *Queensland Sustainable Fisheries Strategy 2017–2027* (Department of Agriculture and Fisheries, 2017c).

A Sea Cucumber Fisheries Working Group (FWG) assists the Department of Agriculture and Fisheries (DAF) with the management of the fishery. While various iterations of the FWG have been in operation since the late 1990s, the most recent iteration was formally established through the *Queensland Sustainable Fisheries Strategy 2017–2027*. The FWG includes a wide range of stakeholders from the scientific community, management agencies, conservation groups, and the commercial and recreational fishing sectors. While the terms of reference are more complicated (Department of Agriculture and Fisheries, 2020b), the FWG:

- Provides advice to Fisheries Queensland on operational issues and management of harvest fishing within the QSCF;
- Assist with the development of management options that are consistent with the *Queensland Sustainable Fisheries Strategy 2017–2027*; and
- Assist with the development of a harvest strategy for the fishery.

Further information regarding the Sea Cucumber Fisheries Working Group, including communiques is available at <u>https://www.daf.qld.gov.au/business-priorities/fisheries/sustainable/fishery-working-groups</u>. Changes being proposed for this fishery are outlined in the *Government direction on fisheries reforms—2018* paper: <u>https://www.daf.qld.gov.au/\_\_\_\_data/assets/pdf\_file/0009/1427238/queensland-government-direction-on-fisheries-reform-2018.pdf</u>

#### 3 Management

The QSCF manages commercial catch and effort using a number of input and output controls including catch limits (TACC limits and Individual Transferrable Quota [ITQ]), gear/vessel restrictions, vessel tracking, limited entry, zoning limitations, and spatial closures. A number of these restrictions including catch limits are applied to the commercial fishery through licence conditions. These conditions are supported by additional restrictions and monitoring requirements contained within an industry-based Memorandum of Understanding (MoU; Section 3.2) and a Performance Measurement

System (PMS; Section 3.3). Under a current management proposal, arrangements outlined in the MoU and PMS will be formalised as part of a broader *Sea Cucumber Fishery Harvest Strategy* (Section 3.4).

#### 3.1 General Restrictions

The number of vessels operating under a single licence is restricted to the primary boat and up to 4 tenders no longer than 7m in length (State of Queensland, 2019). When in operation, tenders must remain within 5 nautical miles of the primary vessel and each licence is not permitted the use of more than 10 divers. Gear is restricted to hand collection and the use of breathing apparatus such as SCUBA/hookah is only permitted in the commercial fishery.

At a species level, output controls are in place for white teatfish (53t TACC limit) and black teatfish (30t TACC limit). These restrictions are complemented by a 308t 'other species' basket TACC limit which incorporates all of the remaining species. This 'other species' basket quota includes a species-specific 225t TACC limit for burrowing blackfish (Department of Agriculture and Fisheries, 2020a). Catch limits for all species are currently enforced through licence conditions and implemented through ITQs.

As a large proportion of the sea cucumber effort occurs within the Great Barrier Reef Marine Park (GBRMP), provisions governing the use of resources within the marine park exert significant influence on the QSCF. For example, fishing (including for sea cucumbers) is prohibited in approximately 37 percent of the marine park. Outside of these protected areas, commercial fishers may apply for permits from the Great Barrier Reef Marine Park Authority (GBRMPA) to harvest sea cucumber in the General Use and Habitat Protection Zones. Further information on GBRMP zoning plan can be found at <u>https://www.gbrmpa.gov.au/access-and-use/zoning/zoning-maps</u>.

In the recreational and charter fishing sectors, fishers are not permitted the use of breathing apparatus (*e.g.* SCUBA or hookah). Harvest rates are restricted by an in-possession limit of 5 sea cucumbers (all species combined) and a total boat limit of 10 individuals (when two or more people on board). While the recreational and charter fishing sectors are not managed or included in the current quota limits, the recreational take of black and white teatfish is prohibited throughout Queensland waters, as is the take of all sea cucumbers south of latitude 20° South near Bowen.

Under the *Fisheries Act 1994*, Aboriginal and Torres Strait Islander peoples are entitled to the use of prescribed traditional and non-commercial fishing apparatus in waters open to fishing. Size and possession limits, and seasonal closures do not apply to Aboriginal and Torres Strait Islander peoples.

#### 3.2 Memorandum of Understanding (MoU)

The MoU is an agreement between licence holders and DAF. This document was created to ensure sustainable and planned distribution of fishing effort to avoid localised depletion (Department of Agriculture and Fisheries, 2020a). This is achieved through the use of the Rotational Harvest Arrangement (RHA) in areas of the fishery that overlap with the GBRMP. The RHA subdivides these areas into 158 zones and restricts fishing access through a three-year rotational program (Fig. 1). Under this program, fishers are permitted access to 53 zones in year one, 53 zones in year two and 52 zones in year three (Fig. 1; Table 1). Each zone can only be fished for a maximum of 18 days every three years and quota holding percentages are used to determine the number of rotational

zones each licence holder can access (Department of Agriculture and Fisheries, 2020a). The RHA has been in place since 2004 and is considered an important tool in achieving and maintaining sustainability within the QSCF (Skewes *et al.*, 2014).

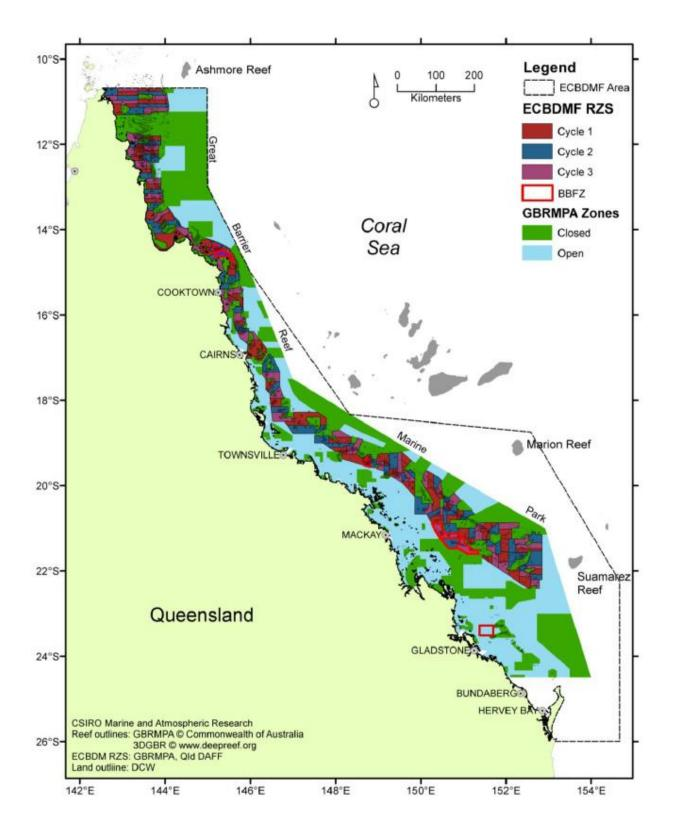
In addition to the RHA, the MoU includes supplementary zoning for the harvesting of burrowing blackfish (Burrowing Blackfish Zones, BFZs; Fig. 1). BFZs have been established at locations where burrowing blackfish are found in high abundances/densities and in areas where the take of sea cucumber is limited almost exclusively to this one species (Department of Agriculture and Fisheries, 2020a). Allowable catch limits are applied to each of these zones and a maximum of 225t can be retained across all regions (Department of Agriculture and Fisheries, 2020a). This catch is included as part of the other species sea cucumber basket quota (308 tonnes). These zones, while not specified in permit conditions or legislation, have specific rules and limits applied:

- No time limit applies when catching burrowing blackfish.
- In the first year of rotation, 15 days are allocated to each operator for the targeting of species other than burrowing blackfish in the BFZs.
- In the second and third rotation years, only burrowing blackfish may be taken.
- The operator who first identifies a BFZ has exclusive use of it for the first rotational year.
- A single fishing trip is limited to fishing operations in either the northern zone (north of 19° south) or the southern zone (south of 19° south, including Marion Reef), but not in both;
- From July 2004, three BFZs have been managed through individual TACCs: Lizard Island 120 t; Bunker Reef 60 t; Gould Reef 45 t.

The MoU also outlines commercial minimum size limits for each species, which are at least 15% larger than their size at maturity (Table 2). The setting of the limit above the size of sexual maturity helps ensure that an animal has reproduced at least once before recruiting to the fishery.

| YEAR 1 |     |     |     | YEAR 2 |      |     |              |     |     | YEAR 3 |     |     |     |     |
|--------|-----|-----|-----|--------|------|-----|--------------|-----|-----|--------|-----|-----|-----|-----|
| C3     | C6  | C7  | C10 | C13    | C1   | C4  | C8           | C11 | М3  | C2     | C5  | C9  | C12 | M1  |
| M2     | M5  | M8  | M11 | M14    | M6   | M9  | M12          | M15 | M18 | M4     | M7  | M10 | M13 | M16 |
| M17    | M20 | M23 | M26 | M29    | M21  | M24 | M27          | M30 | M33 | M19    | M22 | M25 | M28 | M31 |
| M32    | M35 | M38 | M41 | M44    | M36  | M39 | M42          | M45 | M48 | M34    | M37 | M40 | M43 | M46 |
| M47    | M50 | M53 | M56 | M59    | M51  | M54 | M57          | M60 | M63 | M49    | M52 | M55 | M58 | M61 |
| M62    | O1  | 04  | 07  | O10    | O2   | O5  | O8           | O11 | O14 | O3     | O6  | O9  | O12 | O15 |
| O13    | O16 | O19 | O22 | O24    | O17  | O20 | O25          | O28 | O31 | O18    | O21 | O23 | O26 | O29 |
| O27    | O30 | O33 | O36 | O39    | O34  | O37 | O40          | O43 | O46 | O32    | O35 | O38 | O41 | O44 |
| O42    | O45 | O48 | O51 | O54    | O49  | O52 | O55          | O58 | O61 | O47    | O50 | O53 | O56 | O59 |
| O57    | O60 | O63 | O66 | O69    | O64  | O67 | O70          | 073 | O76 | O62    | O65 | O68 | 071 | 074 |
| 072    | O75 | C14 |     |        | O22a | CS1 | AS &<br>Boot |     |     | 077    | CS2 |     |     |     |

**Table 1.** Rotational Harvest Arrangement (RHA) annual zone allocation, including for Ashmore (AS) and Boot (Boot) Reefs



**Figure 1.** Map of the Queensland Sea Cucumber Fishery (formerly the Bêche-de-mer Fishery) as of 2014 showing the RHA zones, existing BFZs, two QSCF offshore fishing zones (Suamarez and Marion Reefs), and one general fishery permit area (Ashmore Reef). The remainder of the GBRMPA area is divided into zones that are either open or closed to sea cucumber fishing (Skewes et al., 2014).

**Table 2.** Minimum size limits for target sea cucumber species in the Queensland Sea Cucumber FisheryMOU.

| Common Name          | Species Name                                | Minimum size limit |
|----------------------|---|--------------------|
| Sandfish             | Holothuria scabra                           | 20cm               |
| White teatfish       | Holothuria fuscogilva                       | 40cm               |
| Prickly redfish      | Thelenota ananas                            | 50cm               |
| Blackfish            | Actinopyga palauensis,<br>Actinopyga spinea | 20cm               |
| Redfish              | Actinopyga echinites                        | 20cm               |
| Surf redfish         | Actinopyga mauritiana                       | 25cm               |
| Black lollyfish      | Holothuria atra                             | 20cm               |
| Greenfish            | Stichopus chloronotus                       | 20cm               |
| Curryfish            | Stichopus herrmanni,<br>Stichopus vastus    | 35cm               |
| Elephant's trunkfish | Holothuria fuscopunctata                    | 40cm               |
| Brown sandfish       | Bohadschia vitiensis                        | 25cm               |
| Leopardfish          | Bohadschia argus                            | 35cm               |
| Amberfish            | Thelenota anax                              | 50cm               |

#### 3.3 Performance Measurement System (PMS)

The PMS formalises the objectives, performance indicators, performance measures and management responses developed by DAF with input from stakeholders (Department of Primary Industries and Fisheries, 2008). The PMS was subject to Management Strategy Evaluation (MSE) testing by the CSIRO (Skewes *et al.*, 2014) and the management regime was found to be working effectively in terms of mitigating the sustainability risks for key species.<sup>1</sup> While the PMS is not legislated, it provides insight on the long-term objectives of the QSCF. The objectives of the PMS are to:

- Maintain stocks of sea cucumbers at sustainable levels, minimise risks of unsustainable harvest and to recover stocks of sea cucumber that are considered to have been fished to below sustainable levels.
- Protect endangered and threatened species.
- Minimise fishery impacts on the ecosystem.
- Ensure adequate compliance.
- Establish management responses if any aspect of the MoU is not adhered to *e.g.* effort in each rotation zone exceeding the permitted 18 days per zone, which can be monitored through vessel tracking.

<sup>&</sup>lt;sup>1</sup> The MSE report is publicly available at: <u>https://publications.csiro.au/rpr/pub?pid=csiro:EP1311565.</u>

Under the PMS, sustainable catch limits (where possible) are set at no more than ≤10% of estimated biomass with 'sustainable' being defined as biomass not falling by ≥15% (Department of Primary Industries and Fisheries, 2008). The intention of the PMS being to ensure catch limits do not exceed 10% of estimated biomass. The PMS also includes Review Reference Points (RRP) or catch triggers for each species (Table 3). These triggers were developed in consultation with CSIRO, are conservative in nature, and account for the fact the stocks are not heavily targeted. If a RRP is exceeded, the PMS includes several management responses that can be applied by DAF. The management responses are listed below from least to most severe:

- Increase the RRP.
- Commit to intervention/further action if a RRP is reached in a subsequent year.
- Allow fishing above RRP to continue for next quota year and require that it remain below RRP until a resource assessment is delivered by industry and partially defined catch limit(s) are endorsed by the FWG.
- Fishing to return to levels below RRP until a resource assessment (with methodology endorsed by the FWG) is delivered by industry and spatially defined catch limit(s) endorsed by the FWG.
- Fishing for species to cease in certain area(s) (key targeted area(s)) and fishing in all other areas to continue below RRP while a resource assessment (with methodology endorsed by FWG) is delivered by industry for the targeted area.
- Fishing for species to cease until a resource assessment (with methodology endorsed by the FWG) is delivered by industry and spatially defined catch limit(s) endorsed by the FWG.

| Species  | Catch trigger           | Species   | Catch trigger |
|--|-------------------------|---|---------------|
| White teatfish (Holothuria fuscogilva)                     | 10.1                    | Sandfish (Holothuria scabra)                              | 15 tonnes     |
| Zone 1<br>Zone 2   | 40 tonnes<br>13 tonnes  | Brown sandfish (Bohadschia marmorata)                     | 25 tonnes     |
| Burrowing blackfish ( <i>Actinopyga spinea</i> )<br>Zone 1 | 15 tonnes               | Golden sandfish ( <i>Holothuria scabra / versicolor</i> ) | 10 tonnes     |
| Zone 2<br>Lizard   | 15 tonnes<br>120 tonnes | Leopardfish (Bohadschia argus)                            | 30 tonnes     |
| Gould  | 45 tonnes               | Surf redfish (Actinopyga mauritiana)                      | 25 tonnes     |
| Bunker   | 60 tonnes               | Deep water redfish ( <i>Actinopyga</i> echinites)         | 25 tonnes     |
|  |                         | Stonefish (Actinopyga lecanora)                           | 10 tonnes     |
| Blackfish (Actinopyga palauensis)                          | 25 tonnes               | Tigerfish (Bohadschia argus)                              | 25 tonnes     |
| Prickly redfish (Thelenota ananas)                         | 40 tonnes               | Greenfish (Stichopus chloronotus)                         | 50 tonnes     |
| Curryfish (Stichopus hermanni)                             | 50 tonnes               | Flowerfish (Bohadschia graeffei)                          | 25 tonnes     |
| Curryfish (Stichopus vastus)                               | 25 tonnes               | Lollyfish ( <i>Holothuria atra</i> )                      | 50 tonnes     |
| Amberfish (Thelonata anax)                                 | 50 tonnes               | Snakefish (Holothuria coluber)                            | 25 tonnes     |
| Elephant trunkfish ( <i>Holothuria fuscopunctata</i> )     | 50 tonnes               | Pinkfish ( <i>Holothuria edulis</i> )                     | 50 tonnes     |

Table 3. Catch triggers listed in the Performance Measurement System (PMS).

#### 3.4 Harvest Strategy

The management regime for the QSCF is complex and relies on a mosaic of restrictions that are imposed on the fishery through licence conditions, the MoU and the PMS. In a number of instances, key restrictions are imposed through instruments that are not fully supported within the legislation and/or rely on a high level of industry-managed support and compliance.

Management of the QSCF has been reviewed as part of the *Queensland Sustainable Fisheries Strategy 2017–2027.* This review is ongoing with DAF progressing a number of reforms that will improve and streamline management arrangements for the fishery. This is being done in consultation with the FWG and as part of the harvest strategy development process. Some of the reforms being considered for the QSCF include:

- Making the minimum size limits part of an industry standard operating procedure.
- Making TACC limits as declared quotas in legislation instead of licence conditions.
- Establishing a harvest strategy which covers:
  - The RHA aspect of the MoU;
  - Sectoral catch shares; and
  - Catch triggers for tier 2 species (see below) and the management responses currently outlined in the PMS.

The Sea Cucumber Fishery Harvest Strategy 2021–2026 was released for public consultation in September 2020. Public consultation closed on 31 January 2021 and the final strategy will be implemented in September 2021 pending approval. The harvest strategy defines three species as Tier 1 target species; black teatfish, white teatfish, and burrowing blackfish. As Tier 1 species, the management regime will include performance indicators surrounding biomass reference points produced by stock assessments. Tier 1 management will also involve reactive trigger points connected to biomass levels, set to reduce fishing pressure as necessary. The remaining sea cucumber species will be classed as Tier 2, and will be managed by reactive catch triggers prompting the implementation of a TACC for relevant species (Department of Agriculture and Fisheries, 2020c).

The above reforms aim to establish a more transparent and predictable decision making framework for the QSCF. More importantly, the harvest strategy will set out a pre-determined management action that will be given effect through the *Fisheries Regulation 2019, Fisheries (Commercial Fisheries) Regulation 2019, Fisheries Declaration 2019* and/or the *Fisheries Quota Declaration 2019.* For example, quota declarations are made under the Regulation, in accordance with decision rules set out in the harvest strategy (Department of Agriculture and Fisheries, 2017a; b). To this extent, the harvest strategy will formalise key aspects of the management regime that are currently contained in the MoU and PMS.

#### 4 Assessment History

In 2004, a fishery-wide assessment investigated the ecologically sustainable management of the fishery against the principles, objectives, and guidelines of Ecologically Sustainable Development (Roelofs, 2004). This assessment has not been updated and an analogous fisheries-wide ERA has yet to be completed for the fishery. This can be partly attributed to the risk-mitigation strategies already employed in the fishery and the (low) level of concern surrounding the impact of the fishery on

byproduct, bycatch, and protected species (Department of Agriculture and Fisheries, 2020a). These factors make the fishery a low priority in terms of ERAs and supports the development of species-specific research projects.

While the 2004 assessment has not been updated, a Management Strategy Evaluation was completed for the fishery in 2014 (Skewes *et al.*, 2014). Outputs from the MSE indicated that the management regime (in general) posed a low risk to most species and reduced the risk of localised depletion. However, this study also identified a number of information gaps, including on the biology, distribution and stock structure of key species. At the time of the assessment, this information was viewed as being critical to the sustainable use of the resource in the GBR (Skewes *et al.*, 2014).

At present, no key species in the QSCF have been the subject of a detailed stock assessment. Limited spatial density analyses have been undertaken for burrowing blackfish and these estimates formed the basis of the BFZ catch triggers (set at 5% of standing biomass). Stock assessments have been identified as a key area by the FWG and are now being progressed through the harvest strategy development process. Under the current harvest strategy schedule, black teatfish and white teatfish will be prioritised for stock assessments (Department of Agriculture and Fisheries, 2020a). The need for subsequent stock assessments will be determined by the species being targeted, harvest rates, and conservation or sustainability concerns.

While stock assessments have not been completed for key species, white teatfish and burrowing blackfish were included in the 2020 *National Status of Australian Fish Stocks* (SAFS). This process classified both species as 'sustainable' in the Queensland East Coast and Torres Strait (Commonwealth) fisheries (Roelofs, 2020; Roelofs *et al.*, 2020) (Appendix B). In previous years, stock status evaluations have been completed for white teatfish and burrowing blackfish in Queensland. In both instances these species were classified as 'sustainable' (Department of Agriculture and Fisheries, 2018) (Appendix B).

Under the *Environment Protection and Biodiversity Conservation Act 1999* (EPBC Act), species being exported from Australia must originate from an approved commercial source such as a Wildlife Trade Operation (WTO). Prior to 2019, black and white teatfish were exempt from requiring an export approval due to the fishery being included on the List of Exempt Native Species (LENS). In 2019, a proposal to include black and white teatfish in CITES Appendix II was adopted. This listing came into effect in August 2020 and triggered a review of the export approval for this fishery. In a subsequent re-assessment, the QSCF was granted conditional WTO approval. Among these conditions was a requirement to undertake further assessment and monitoring of key species (black teatfish, white teatfish). In line with this condition, a survey assessing the population biomass of black teatfish was completed in April 2021, the results of which will be included in future stock assessments. Similarly, a feasibility study was completed to assess the population biomass of white teatfish.

#### 5 Licence & Symbol Summary

#### 5.1 Commercial fishing authorities / fishery symbols

Access to Queensland's commercial fisheries is managed using fishery symbols that define what gear can be used in each fishery (*e.g.* N = net, L = line) and the area of operation. In each fishery, the total number of symbols represents the number of fishers that could potentially access the fishery at any one time. This differs from data on the number of 'active' licences, which represents the number of operators that have used their symbol to access the fishery over a 12-month period.

The B1 fishery symbol covers all commercial sea cucumber hand collection operations on the Queensland east coast. This symbol does not include the harvest of sea cucumber in adjacent areas (*e.g.* the Gulf of Carpentaria or the Torres Strait) and catch/effort from these regions have not been included in the Scoping Study. There are currently 18 B1 fishery symbols that can be used in the QSCF. As Queensland has a limited licencing policy, this number will not increase without management intervention.

#### 5.2 Trends in commercial fishing authorities

Reporting systems used by DAF will classify a licence as 'active' when the operator has reported catch and effort from a fishery. This will be done irrespective of the days fished, the frequency of the fishing events or the amount of catch that is reported. Consequently, data on the number of 'active' licences may include operators that have fished infrequently, have small catch quantities or undertake very limited fishing events.

In addition, fishing symbols can be transferred (permanently or temporarily) to another licence. In these instances, the reporting system may show that two separate licences were active in the fishery, despite the operators using the same fishery symbol at different times of the year (*e.g.* the licence holder and the lessee). As a result, the number of 'active' licences for some years may exceed the total number of symbols (Table 4). Despite these anomalies, data on the number of active licences was presented as it provides insight into the number of operators that accessed the QSCF over a 12-month period.

**Table 4.** QSCF data summary including fishing symbols, active licences, retained catch and effort. Effort data were sourced from AIVR and commercial logbooks, with catch data sourced from Buyers Reporting Logbooks. Effort is reported in primary vessel days. Note: Where active licences appear higher than the total number of fishing symbols, this is a result of 'licence leasing' as discussed above.

| Financial year | No. symbols | Active licences | Effort (primary vessel days) | Catch (tonnes) |
|----------------|-------------|-----------------|------------------------------|----------------|
| 2000-2001      | 17          | 21              | 1,010                        | 244            |
| 2001-2002      | 18          | 21              | 1,178                        | 262            |
| 2002-2003      | 18          | 20              | 970                          | 283            |
| 2003-2004      | 18          | 21              | 1,024                        | 267            |
| 2004-2005      | 18          | 21              | 804                          | 367            |
| 2005-2006      | 18          | 24              | 852                          | 286            |
| 2006-2007      | 18          | 13              | 805                          | 284            |
| 2007-2008      | 18          | 12              | 869                          | 317            |
| 2008-2009      | 18          | 9               | 703                          | 356            |
| 2009-2010      | 18          | 8               | 665                          | 355            |
| 2010-2011      | 18          | 6               | 610                          | 387            |
| 2011-2012      | 18          | 6               | 535                          | 329            |
| 2012-2013      | 18          | 7               | 525                          | 334            |
| 2013-2014      | 18          | 4               | 489                          | 318            |
| 2014-2015      | 18          | 7               | 528                          | 361            |
| 2015-2016      | 18          | 5               | 534                          | 356            |
| 2016-2017      | 18          | 4               | 532                          | 338            |
| 2017-2018      | 18          | 5               | 418                          | 314            |
| 2018-2019      | 18          | 6               | 581                          | 302            |
| 2019-2020      | 18          | 6               | 382                          | 395            |

Data collected from the fishery show that participation rates in the QSCF peaked between 2000 and 2006. After which, the number of active licences declined by approximately 70% before stabilising at around four and seven active licences per financial year over (Table 4). As symbol numbers remained the same from 2000 to 2020, this decline is likely due to changing fishing behaviours, changes in market demand, and licence consolidation *verse* management intervention (*e.g.* licence buybacks). Active licence variance is complex and difficult to quantify. However, the observed variability may relate to the availability of skippers/divers, quota transfers across licences, weather events, streamlining the number of owners of a licence, and various other phenomenon.

#### 6 Catch & Effort

#### 6.1 Data Collection

Catch and effort in the QSCF is monitored from multiple data sources. Fishers utilise the *Automated Interactive Voice Recording* (AIVR) system to prior report catches before coming into port, and *Unloaded Fish Notices* once landed. Managers use this information to monitor quota usage, and (if applicable) implement additional measures if/when the TACC limits are approached and reached.

Catch in the QSCF can also be verified using the *Beche-de-mer Buyers Reporting Logbook* (BB02) (Appendix C). This logbook is used at the point of sale and functions in the same way as *Catch Disposal Records* (CDR). This logbook provides a more detailed, species-specific account of the weighed and processed product, and provides an added method to validate data collected through AIVR and Unloaded Fish Notices.

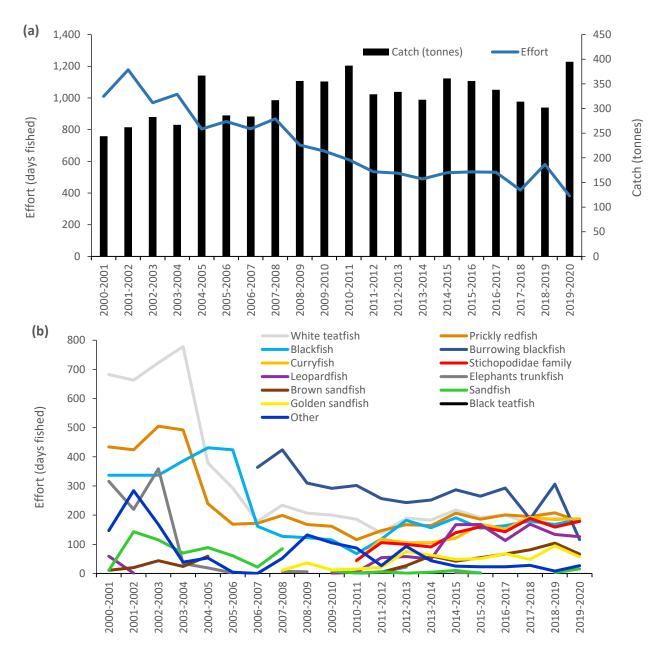
Fishers must also complete the *Bêche-de-mer and Trochus Fisheries Logbook* (BD04) (Appendix D). This commercial logbook records information on;

- The retained catch;
- Fishing times;
- Location of catch and effort;
- Fishing equipment used (in this case, the number of divers and diving hours).

While commercial logbooks record catch, historical records are based on numbers of individuals and required the use of an estimated weight conversion factor. This, at times, overestimated the amount of catch being retained in this fishery. This situation was rectified in 2014 with the introduction of the BD04 commercial logbook. While noting these improvements, *Buyers Reporting Logbook* data / *Unloaded Fish Notices* provide a more accurate account of historical catch trends and individual rates of harvest in this fishery. For this reason, catch data collected through the *Buyers Reporting Logbook* and *Unloaded Fish Notices* is used to monitor long-term catch trends, assess individual rates of harvest and account for quota usage (*Unloaded Fish Notices* only). This same data is also used in stock assessments and indicative sustainability evaluations (*e.g.* SAFS). In line with this approach, all data presented in this Scoping Study is based on the *Buyers Reporting Logbook* data and *Unloaded Fish Notices* (Table 4; Fig. 2; Appendix E).

There are no discards in the QSCF due to the highly selective nature of hand collection fisheries, and as such there is no requirement to report this. Interactions with Species of Conservation Interest (SOCI) are required to be reported in the SOCI logbook. However, the QSCF has low to negligible interactions with the SOCI.

Reporting requirements for the QSCF are also being reviewed as part of the harvest strategy development process. This review will consider the suitability and applicability of implementing more responsive catch reporting systems *e.g.* introducing electronic logbooks (via a smartphone application) to enable reporting of catch and effort in real time. These initiatives build on measures already in place in the fishery *e.g.* mandating the use of the *Vessel Monitoring System*. A summary of *Buyers Reporting Logbook* catch data (2000–2020 inclusive) is provided in Appendix E.



**Figure 2.** Catch and effort summary for the QSCF: a) catch and effort trends from 2000/01–2019/20 (inclusive) and b) annual effort (days fished) trends for each species in the QSCF. Commercial logbook data used for effort, with Buyers Reporting Logbook data used for catch. 'Other' refers to the species displaying less than 600 days fished total over the 2000/01–2019/20 period including: 'sea cucumbers', 'beche de mer - unspecified', surf redfish (A. mauritiana), amberfish (T. anax), black lollyfish (H. atra), redfish (A. obesa), stonefish (A. lecanora), greenfish (S. chloronotus), and long stickyfish.

#### 6.2 Effort

Effort (days fished) in the QSCF peaked in the 2001/02 financial year and declined progressively over the post 2007/08 period (Table 4; Fig. 2a). While showing a degree of variability, these declines have stabilised since 2011/12 with total effort fluctuating between 380 and 580 days fished (Table 4; Fig. 2). While difficult to quantify, this decline could be attributed to a range of factors including changing fishing behaviour, shifting effort to adjacent jurisdictions (*e.g.* Torres Strait), management interventions, and the expansion of the GBRMP representative areas program.

The majority of the sea cucumber effort is directed towards white teatfish, burrowing blackfish, prickly redfish, curryfish, blackfish, and now black teatfish. When combined, these six species account for more than 70% of the effort reported against B1 licences over the 2000/01–2019/20 period (Fig. 2). Data collected over this period shows effort for five<sup>2</sup> of these species declined after 2004; along with a number of the secondary species (Fig. 2b). Changes made to the management arrangements for the main target species would more than likely have contributed to this decline *e.g.* the introduction of the RHA, BFZs and species-specific TACC limits.

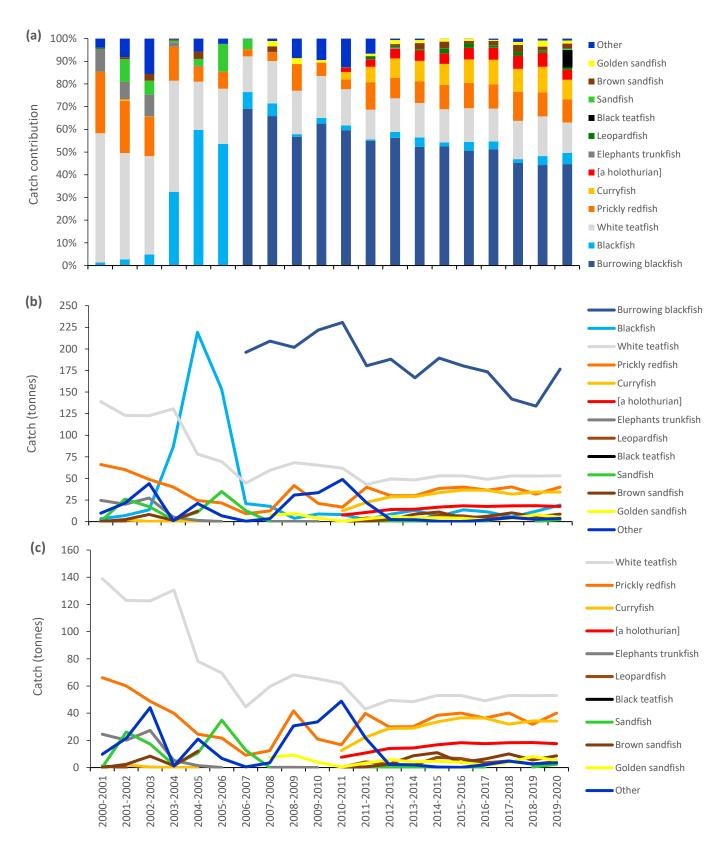
Sea cucumber effort has spread over time with a large proportion of the east coast effort grids now registering between one and 10 days fished. However, the majority of effort remains localised around areas north of Cairns, to the east of Mackay/Rockhampton, and along the Great Barrier Reef. Rotational harvesting is used within these fishing grounds to reduce the risk of localised depletions and the overexploitation of key sea cucumber species (Fig. 1). On this basis, the fishing grounds are divided up into zones to be fished on a rotational basis only once every three years (see Section 3.2). Due to privacy factors involved in Queensland Fisheries reporting, effort distribution maps cannot be provided for fisheries operating with less than five vessels.

#### 6.3 Catch

Catch data for the QSCF gives an absolute value (*i.e.* not Catch per Unit Effort) of what is harvested across the Queensland east coast (Fig. 2). This data shows some variability and catch trends display low to moderate symmetry with those observed in the effort data. For example, total catch over the 2000/01 to 2019/20 period increased (244t in 2000/01, 395t in 2019/20) with participation rates and effort (days fished) both decreasing (Table 4, Fig. 2). Across the reporting period, the specificity of logbook reporting requirements has improved with the fishery moving towards finer-scale or species-specific reporting. This is particularly evident in the post-2014 period (Fig. 3a) where logbooks were changed to accommodate species-specific reporting for curryfish (*S. herrmanni* and *S. vastus*), golden sandfish and brown sandfish. These changes have seen a fanning out of the sea cucumber data / catch contribution percentages (Fig. 3a).

Catch data for the QSFC shows a general diversification of the harvest percentages from the 2010/11 and 2011/12 financial years. In the pre-2010/11 period, the catch was largely dominated by white teatfish and the blackfish / burrowing blackfish complex. While white teatfish and burrowing blackfish are still retained in notable quantities, prickly redfish and curryfish have increased in prominence (Fig. 3a; c). Within the current fishing environment, six species make up around 90% of the reported catch: burrowing blackfish, white teatfish, black teatfish, prickly redfish, curryfish, and blackfish (Fig. 3a).

<sup>&</sup>lt;sup>2</sup> The TACC limit for black teatfish was set at 0t from 1999 up until the 2019/20 season,



**Figure 3.** Species composition summary: a) Species proportions, b) catch (t), c) catch burrowing blackfish and blackfish (deepwater) for better visual interpretation of the composition data of lesser harvested species. Note: 'Other' includes: 'sea cucumbers' 'beche de mer – unspecified', surf redfish (A. mauritiana), amberfish (T. anax), black lollyfish (H. atra), redfish (A. obesa), stonefish (A. lecanora), greenfish (S. chloronotus), and long stickyfish.

Species compositions have varied through time and reflect broader changes in the management regime and logbook reporting requirements (Fig. 3a; Appendix E). This is best exemplified by catch data for blackfish (*Actinopyga palauensis*) and burrowing blackfish (*Actinopyga spinea*). Prior to 2006/07, 'blackfish' harvest was one of the more dominant features of sea cucumber harvest, making up 30–60% of the species composition (Fig. 3a). In the post-2006/07 period, catch for this species declined markedly and it was superseded by burrowing blackfish as the most targeted species (up to 70% of the total catch) (Appendix E). This change is linked directly to logbook amendments and the implementation of finer scale species reporting. This suggests that, while blackfish are retained in this fishery, percentages reported in the post 2006/07 are more representative of the harvest rates for this species (Fig. 3a).

Other examples of where management changes have influenced catch compositions include the introduction of BFZs and the re-commencement of fishing of black teatfish. BFZs and the associated species-specific TACC (225t) were introduced in 2004 and provided a direct mechanism to manage the catch of this species. Since their inception, burrowing blackfish has tapered off with the species now comprising around 45% of the reported catch (Fig. 3). In the black teatfish example, the species was previously managed under a 0t TACC. In 2019/20 the TACC limit was increased with black teatfish catch proportions mirroring that of prickly redfish and curryfish at 8–10% (30-40t) (Fig. 3a).

#### 6.4 Bycatch including Species of Conservation Interest

As a hand collectable fishery, bycatch in the QSCF will be confined to target species that do not meet the regulations *e.g.* those that have previously been classified as 'no take' or species that are below minimum legal size limits. While it is possible for operators to encounter Species of Conservation Interest in an active fishing environment, the likelihood of interactions occurring with fishing apparatus is negligible due to the apparatus being used and the fishing method being employed.

#### 7 References

Department of Agriculture and Fisheries (2017a). *Queensland Harvest Strategy Guidelines*. Brisbane: Queensland Department of Agriculture and Fisheries.

Department of Agriculture and Fisheries (2017b). *Queensland Harvest Strategy Policy*. Brisbane: Queensland Department of Agriculture and Fisheries.

Department of Agriculture and Fisheries (2017c). Queensland Sustainable Fisheries Strategy 2017–2027. Available at <u>https://www.daf.qld.gov.au/business-priorities/fisheries/sustainable/sustainable/fisheries-strategy-overview</u> (Accessed 13 October 2020).

Department of Agriculture and Fisheries (2018). Queensland stock status results. Available at <u>https://www.daf.qld.gov.au/business-priorities/fisheries/monitoring-research/data-reporting/status-</u><u>queensland-fish-stocks</u> (Accessed 14 December 2020).

Department of Agriculture and Fisheries (2020a). Assessment of the Queensland Sea Cucumber Fishery (East Coast) (formerly the Queensland East Coast Bêche-de-mer Fishery). Available at <u>https://www.environment.gov.au/system/files/pages/8f14dda4-e744-4170-8124-5f8e1c654d16/files/qld-sea-cucumber-assessment-sept-2020.pdf</u> (Accessed 14 December 2020).

Department of Agriculture and Fisheries (2020b). Sea Cucumber Fishery Working Group. Available at <a href="https://www.daf.qld.gov.au/business-priorities/fisheries/sustainable/fishery-working-groups/sea-cucumber-working-group">https://www.daf.qld.gov.au/business-priorities/fisheries/sustainable/fishery-working-groups/sea-cucumber-working-group</a> (Accessed 23 June 2021).

Department of Agriculture and Fisheries (2020c).Sea Cucumber Harvest Strategy: 2021-2026.ConsultationDraft.Availableat<a href="https://www.daf.qld.gov.au/business-priorities/fisheries/sustainable/harvest-strategy">https://www.daf.qld.gov.au/business-priorities/fisheries/sustainable/harvest-strategy</a> (Accessed 15 March 2021).

Department of Primary Industries and Fisheries, Q. (2008). Performance Measurement System: Queensland East Coast Beche-de-mer Fishery. Available at <u>https://www.daf.qld.gov.au/\_\_data/assets/pdf\_file/0007/52774/Fisheries-PMS-Beche-de-mer-2008.pdf</u> (Accessed 28 January 2021).

Roelofs, A. (2004). Ecological assessment of Queensland's East Coast Beche-de-mer Fishery. In *Department of Primary Industries and Fisheries, Queensland Government.* 

Roelofs, A. (2020). Status of Australian Fish Stocks: Burrowing Blackfish (2020). Available at <u>https://www.fish.gov.au/report/288-Burrowing-Blackfish-(Sea-Cucumber)-2020</u> (Accessed 2021).

Roelofs, A., Butler, I. & Grubert, M. (2020). Status of Australian Fish Stocks: White Teatfish (2020). Available at <u>https://www.fish.gov.au/report/287-White-Teatfish-(Sea-Cucumber)-2020</u> (Accessed 2021).

Skewes, T., Plagányi, E., Murphy, N., Pascual, R. & Fischer, M. (2014). Evaluating rotational harvest strategies for sea cucumber fisheries. *CSIRO. Brisbane*, pp. 176. CC BY 173.170.

State of Queensland (2019). Fisheries (Commercial Fisheries) Regulation 2019.

#### 8 Appendices

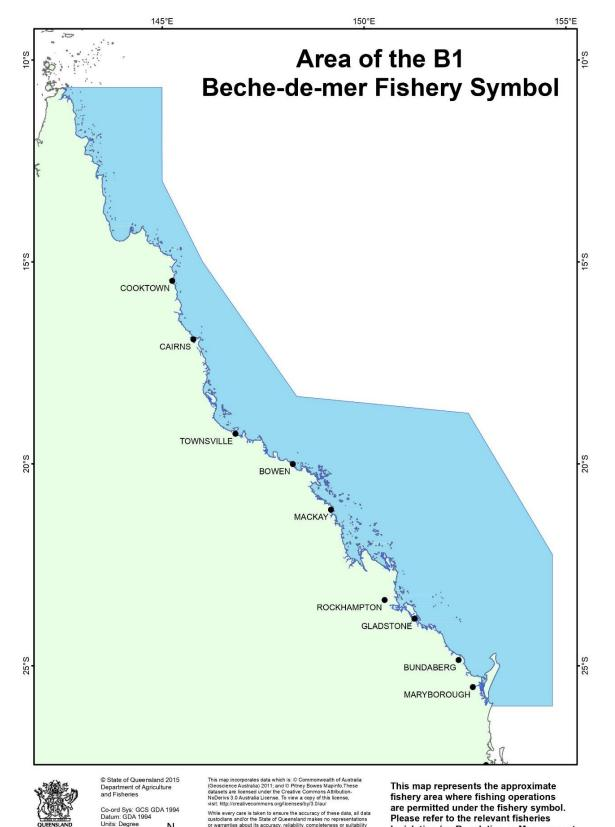
**Appendix A**—The B1 fishing symbol area for the Queensland Sea Cucumber Fishery (QSCF) – formerly the Bêche-de-mer Fishery.

**Appendix B**—Summary of the selected species retained in the Queensland Sea Cucumber Fishery that are assessed as part of the National Status of Australian Fish Stocks (SAFS) and Queensland Stock Status Process.

Appendix C—Beche-de-mer Buyer's Reporting Logbook (BB02)

Appendix D—Commercial fisher Beche-de-mer and Trochus Fisheries Trip Logbook (BD04)

Appendix E—Total annual catch (tonnes) for the QSCF by individual species.



e) for all e

ult of t

vay and for any re

**Appendix A**—The B1 fishing symbol area for the Queensland Sea Cucumber Fishery (QSCF) (formerly Bêche-de-mer Fishery).

Queensland Sea Cucumber Fishery, Scoping Study 2021

legislation (eg Regulation or Management

Plan) for the exact boundaries of an area.

**Appendix B**—Summary of the selected species retained in the Queensland Sea Cucumber Fishery that are assessed as part of the National Status of Australian Fish Stocks (SAFS) and Queensland Stock Status processes.

Note: Queensland Stock Status assessments ceased after 2017. Greater emphasis is now placed on the results of National SAFS assessments conducted every two years.

| Species  | Stock name                                 | 2015 QLD<br>stock status<br>(Non-SAFS<br>year) | 2016 SAFS<br>status | 2017 QLD<br>stock status<br>(Non-SAFS<br>year) | 2018 SAFS<br>status | 2020 SAFS<br>status |
|--|--|--|---------------------|--|---------------------|---------------------|
| White teatfish<br>(Holothuria<br>fuscogilva)     | 'East Coast<br>Sea<br>Cucumber<br>Fishery' | Sustainable                                    | Not<br>assessed     | Sustainable                                    | Sustainable         | Sustainable         |
| Black teatfish<br>(Holothuria<br>whitmaei)       | 'Eastern<br>Australia'                     | Not<br>assessed                                | Not<br>assessed     | Not<br>assessed                                | Not<br>assessed     | Not<br>assessed     |
| Burrowing<br>blackfish<br>(Actinopyga<br>spinea) | 'East Coast<br>Queensland'                 | Sustainable                                    | Not<br>assessed     | Sustainable                                    | Not<br>assessed     | Sustainable         |

#### Appendix C—Beche-de-mer Buyer's Reporting Logbook (BB02)

| Beche-de-mer Buyers Reporting Logbook - BB02 |              |        |                                 |    |      |  |  |
|--|--------------|--------|---------------------------------|----|------|--|--|
| LOGBOOK NO. 6                                | 2 <b>P</b>   | AGE    | NO.                             |    |      |  |  |
| Buyer Licence No                             | Bi           | iyer/C | ompany Nai                      | ne |      |  |  |
| Contact Person                               | PI           | ione Ì | amber                           |    |      |  |  |
| Date of Purchase                             | <b>I</b>     |        |                                 |    |      |  |  |
| Prior transaction #:                         |              |        |                                 |    |      |  |  |
| Purchased from:<br>Authority/Permit Holder   |              |        |                                 |    |      |  |  |
| Species                                      | No. of piece | 25     | Species wei<br>(KG)<br>purchase |    | Form |  |  |
| Burrowing blackfish                          |              |        |                                 |    |      |  |  |
| Curryfish Hermani                            |              |        |                                 |    |      |  |  |
| White teatfish                               |              |        |                                 |    |      |  |  |
| Curryfish Vastus                             |              |        |                                 |    |      |  |  |
| Prickly redfish                              |              |        |                                 |    |      |  |  |
| Blackfish (Paluensis)                        |              |        |                                 |    |      |  |  |
| Golden sandfish                              |              |        |                                 |    |      |  |  |
| Brown Sandfish                               |              |        |                                 |    |      |  |  |
|  |              |        |                                 |    |      |  |  |
|  |              |        |                                 |    |      |  |  |
| TOTAL  |              |        |                                 |    |      |  |  |

| Dasha da may Duraw  | Departing | Loghaphy DD01  |
|---------------------|-----------|----------------|
| Beche-de-mer Buyers | Reporting | L02000K - BB02 |

Declaration: I declare that the above information is true and correct

Beche-de-mer Buyers Reporting Logbook - BB02

| LOGBOOK NO.                                | 62                 | PAGE  | NO.                                 |      |  |
|--|--------------------|-------|-------------------------------------|------|--|
| Buyer Licence No.                          | Buyer/Company Name |       |                                     |      |  |
| Contact Person                             |                    | Phone | Number                              |      |  |
| Date of Purchase                           |                    |       |                                     |      |  |
| Prior transaction #:                       |                    |       |                                     |      |  |
| Purchased from:<br>Authority/Permit Holder |                    |       |                                     |      |  |
| Species                                    | No. of p           | leces | Species weight<br>(KG)<br>purchased | Form |  |
| Burrowing blackfish                        |                    |       |                                     |      |  |
| Curryfish Hermani                          |                    |       |                                     |      |  |
| White teatfish                             |                    |       |                                     |      |  |
| Curryfish Vastus                           |                    |       |                                     |      |  |
| Prickly redfish                            |                    |       |                                     |      |  |
| Blackfish (Paluensis)                      |                    |       |                                     |      |  |
| Golden sandfish                            |                    |       |                                     |      |  |
| Brown Sandfish                             |                    |       |                                     |      |  |
|  |                    |       |                                     |      |  |
|  |                    |       |                                     |      |  |
| TOTAL                                      |                    |       |                                     |      |  |

Declaration: I declare that the above information is true and correct

| Signature Date Signature Date |  | Date | Signature | Date |
|-------------------------------|--|------|-----------|------|
|-------------------------------|--|------|-----------|------|

| Bêche-de-mer and Trochus Fisheries Trip Logbook |                |                       |          |   |                                     |  |                |                          |   |                                 |         |                                |                    |                               |          |   |         |                           |           |                            |          |                   |                  |                            |           |                           |         |                                 |           |              |   |        |  |
|---|----------------|-----------------------|----------|---|-------------------------------------|--|----------------|--------------------------|---|---------------------------------|---------|--------------------------------|--------------------|-------------------------------|----------|---|---------|---------------------------|-----------|----------------------------|----------|-------------------|------------------|----------------------------|-----------|---------------------------|---------|---------------------------------|-----------|--------------|---|--------|--|
| Queenst<br>Governm<br>Logb                      | ent<br>ook No. | Page N                | 0.       |   | Vessel Na                           | ше   |                |                          | oat Ma  |                                 |         |                                |                    | 's/Nomin                      |          |   |         |                           |           | cence No                   | <u> </u> |                   |                  |                            | 1         | то/                       |         | <b>DED PERIO</b>                | Boa       | nt Activ     | ECIFY:<br>vity Code .<br>vity Code .          | v      | BD04<br>Venios 04                                  |
|   |                | ity or Non<br>n Codes | F-       | DAILY C.  | ATCH AND EFF                        | ORT DETAILS  | MUST           | BE CON                   | IPLETE  | D BY TH                         | E END O | F EACH                         | FISHIN             | G DAY. L                      | OGSE     | HEETS AR                                    | е то    | BE RET                    | URNE      | <b>D TO TH</b>             | LO       | GBOOK             | SECT             | ION WIT                    | HIN 7     | DAYS O                    | FTH     | E LAST D                        | AY O      | FEAC         | H FISHIN                                      | IG TRI | IP   |
| Fishing   |                |                       | . 0      |   |                                     | Departed f   | from .         |                          |   |                                 |         |                                |                    |                               | c        | Dn  | /.      |                           | /         | At                         |          |                   | .am/             | 'pm                        |           |                           |         |                                 | I         | Bêche-       | de-mer Fo                                     | orm Co | des  |
| Searching 1                                     |                |                       | . 1      | Quota Reporter Prior Notice Numbe               |                                     |  |                |                          |   |                                 | er      | r Amended Prior Notice Number  |                    |                               |          |   |         |                           |           |                            |          |                   |                  |                            |           |                           |         | S = Salted FB = Frozen & Boiled |           |              |   |        |  |
| Steaming 2                                      |                |                       | • 2      | EFFORT  |                                     |  |                |                          |   |                                 |         | HARVEST INFORMATION            |                    |                               |          |   |         |                           |           |                            |          |                   |                  |                            |           |                           |         | Kur .                           |           |              |   |        |  |
| Not<br>fishing                                  |                |                       | 3        | Fishing Location<br>(position of maximum catch) |                                     |  | Effort Details |                          |   | Trochus 33                      |         | Burrowing<br>Blackfish<br>(BB) |                    | Curryfish<br>hermanni<br>(CH) |          | Teatfish vast                               |         | Curryfi<br>vastus<br>(CV) |           | Prickly<br>Redfish<br>(PR) |          | Blackfish<br>(BF) |                  | Golden<br>Sandfish<br>(GS) |           | Brown<br>Sandfish<br>(BS) |         | Other BDM<br>Species            |           | M            | tteraction with<br>vation interest<br>circle) |        |  |
| Day   | Month          | Year                  |          | Latitude<br>or<br>Grid<br>or Reef I             | Longitude<br>or<br>Site<br>D Number | Rotational Zone or<br>Burrowing<br>Blackfish Zone<br>(eg. O41 or Lizard) | No. Collectors | Total<br>Collector Hours | Harvest<br>Method<br>( <u>H</u> ookah<br><u>S</u> cuba<br><u>W</u> ading) | Avg.<br>Harvest<br>Depth<br>(m) | Number  | Weight (kg)                    | BDM Target Species | Weight (kg)                   | Form     | Weight (kg)                                 | Form    | Weight (kg)               | Form      | Weight (kg)                | Form     | Weight (kg)       | Form             | Weight (kg)                | Form      | Weight (kg)               | Form    | Weight (kg)                     | Form      | Species Code | Weight (kg)                                   | Form   | Did you have an in<br>species of conser<br>(please |
|   |                |                       |          |   |                                     |  |                |                          |   |                                 |         |                                |                    |                               |          |   |         |                           |           |                            |          |                   |                  |                            |           |                           |         |                                 |           |              |   |        | Y N  |
|   |                |                       |          |   |                                     |  |                |                          |   |                                 |         |                                |                    |                               |          |   |         |                           |           |                            |          |                   |                  |                            |           |                           |         |                                 |           |              |   |        | Y N  |
|   |                |                       |          |   |                                     |  |                |                          |   |                                 |         |                                |                    |                               |          |   |         |                           |           |                            |          |                   |                  |                            |           |                           |         |                                 |           |              |   |        | Y N  |
|   |                |                       |          |   |                                     |  |                |                          |   |                                 |         |                                |                    |                               |          |   |         |                           |           |                            |          |                   |                  |                            |           |                           |         |                                 |           |              | <u> </u>                                      | H      | Y N  |
|   |                |                       |          |   |                                     |  |                |                          |   |                                 |         |                                |                    |                               |          |   |         |                           |           |                            |          |                   |                  |                            |           |                           |         |                                 | $\square$ |              | <u> </u>                                      | H      | Y N  |
|   |                |                       |          |   |                                     |  |                |                          |   |                                 |         |                                |                    |                               |          |   |         |                           |           |                            |          |                   |                  |                            |           |                           |         |                                 |           |              |   |        | Y N  |
|   |                |                       | $\vdash$ |   |                                     |  |                |                          |   |                                 |         |                                |                    |                               | ┢        |   |         |                           |           |                            | +        |                   |                  |                            |           |                           |         |                                 | $\vdash$  |              |   |        | Y N  |
| -   |                |                       |          |   |                                     |  |                |                          |   |                                 |         |                                |                    |                               |          |   |         |                           |           |                            | -        |                   |                  |                            |           |                           |         |                                 | $\vdash$  |              |   |        | Y N  |
| <u> </u>  |                |                       |          |   |                                     |  |                |                          |   |                                 |         |                                |                    |                               | $\vdash$ |   |         |                           |           |                            |          |                   |                  |                            | $\square$ |                           |         |                                 | $\vdash$  |              |   |        | Y N  |
|   |                |                       |          |   |                                     |  |                |                          |   |                                 |         |                                |                    |                               |          |   |         |                           |           |                            | -        |                   |                  |                            |           |                           |         |                                 | $\vdash$  |              |   |        | Y N  |
| $\vdash$  |                |                       | +        |   |                                     |  |                | -                        |   |                                 |         |                                |                    |                               | -        |   |         |                           |           |                            |          |                   |                  |                            | $\vdash$  |                           |         |                                 | $\vdash$  |              |   |        | Y N  |
| $\vdash$  |                |                       | $\vdash$ |   |                                     |  |                | -                        |   |                                 |         |                                |                    |                               | $\vdash$ |   |         |                           | H         |                            | +        |                   | $\left  \right $ |                            | $\vdash$  |                           |         |                                 | $\vdash$  |              | <u> </u>                                      |        | Y N  |
|   |                |                       | $\vdash$ |   |                                     |  |                |                          |   |                                 |         |                                |                    |                               | $\vdash$ |   |         |                           | $\square$ |                            | $\neg$   |                   |                  |                            | $\vdash$  |                           |         | I                               | $\vdash$  |              |   |        | Y N  |
|   |                |                       |          |   |                                     | I  |                | I                        |   | in Total                        |         |                                |                    |                               |          |   |         |                           | Ц         |                            |          |                   |                  |                            | Ц         |                           |         |                                 | Ч         |              | <u> </u>                                      | Ц      |  |
| Comme   | Trip Total:    |                       |          |   |                                     |  |                |                          |   |                                 |         | <u> </u>                       |                    | the SOCI lo                   | gbook    | aformation It<br>. The weight<br>r's/Nomine | ; provi | ided in this lo           | ogbook    | are estimate               | 5.       |                   |                  |                            |           |                           | ons wit | th species of o                 |           |              | iterest have b                                |        | orted in   |

#### Appendix C—Total annual catch (tonnes) for the QSCF by individual species.

Note: The fishery season runs from 1 July to 30 June. Species names are shown as they are reported in the Buyers Reporting Logbook. Some species are reported under general species groupings (e.g. [a holothurian], Black fish, Bechede-mer - unspecified). These species groupings are likely to contain species also reported under species-specific catch categories. Where a zero (0t) catch is indicated for a species/complex in a particular year, this reflects a total catch of less than 1t. Where no catch is shown, this indicates where no catch has been reported for the species in a particular year.

|                            | Annual Catch (tonnes) by Financial Year |           |           |           |           |           |           |           |           |           |           |           |           |           |           |           |           |           |           |           |
|----------------------------|---|-----------|-----------|-----------|-----------|-----------|-----------|-----------|-----------|-----------|-----------|-----------|-----------|-----------|-----------|-----------|-----------|-----------|-----------|-----------|
| Species                    | 2000-2001                               | 2001-2002 | 2002-2003 | 2003-2004 | 2004-2005 | 2005-2006 | 2006-2007 | 2007-2008 | 2008-2009 | 2009-2010 | 2010-2011 | 2011-2012 | 2012-2013 | 2013-2014 | 2014-2015 | 2015-2016 | 2016-2017 | 2017-2018 | 2018-2019 | 2019-2020 |
| Blackfish - burrowing      |   |           |           |           |           |           | 196       | 209       | 202       | 222       | 231       | 181       | 188       | 167       | 189       | 180       | 173       | 142       | 134       | 177       |
| White teat fish            | 139                                     | 123       | 123       | 131       | 78        | 70        | 45        | 59        | 68        | 65        | 62        | 43        | 49        | 48        | 53        | 53        | 49        | 53        | 53        | 53        |
| Prickly red fish           | 66                                      | 60        | 49        | 40        | 24        | 22        | 9         | 12        | 42        | 21        | 17        | 40        | 30        | 30        | 38        | 40        | 36        | 40        | 32        | 40        |
| Black fish                 | 3                                       | 7         | 14        | 87        | 219       | 153       | 21        | 18        | 4         | 9         | 8         | 2         | 9         | 13        | 6         | 14        | 11        | 5         | 12        | 19        |
| Curryfish                  | 0                                       | 2         | 0         | 0         | 0         |           |           |           |           |           | 13        | 22        | 29        | 29        | 34        | 37        | 36        | 32        | 34        | 34        |
| Black teat fish            |   |           |           |           |           |           |           |           |           |           |           |           |           |           |           |           |           |           |           | 30        |
| [a holothurian]            |   |           |           |           |           |           |           |           |           |           | 8         | 11        | 14        | 14        | 17        | 18        | 18        | 18        | 18        | 18        |
| Sea cucumbers              |   |           |           |           |           |           |           | 3         | 27        | 33        | 49        | 22        | 1         | 1         |           |           | 0         | 4         | 3         | 1         |
| Sand fish                  | 0                                       | 26        | 17        | 2         | 11        | 35        | 13        | 0         |           |           | 0         | 0         | 0         | 0         | 0         | 0         | 0         |           | 0         | 2         |
| Brown sandfish             | 0                                       | 2         | 8         | 1         | 12        |           |           | 8         |           |           | 0         | 1         | 2         | 9         | 11        | 4         | 6         | 10        | 6         | 9         |
| Elephants trunk fish       | 24                                      | 20        | 27        | 5         | 1         | 0         |           | 0         | 0         | 0         |           | 0         | 2         |           |           |           | 0         |           |           |           |
| Golden sandfish            |   |           |           |           |           |           |           | 7         | 9         | 4         | 0         | 3         | 6         | 4         | 5         | 4         | 2         | 4         | 8         | 5         |
| Beche de mer - unspecified |   | 2         | 21        | 0         | 17        | 7         |           |           |           |           |           |           |           |           |           |           |           | 0         |           | 1         |
| Leopardfish                | 1                                       | 0         |           |           |           |           |           |           |           |           | 0         | 4         | 2         | 2         | 7         | 7         | 3         | 5         | 3         | 4         |
| Surf red fish              | 3                                       | 13        | 2         | 0         | 4         | 0         | 0         | 0         | 3         |           | 0         | 0         | 0         | 1         | 0         | 0         |           | 0         | 0         | 0         |
| Black lolly fish           | 2                                       | 2         | 15        |           |           |           |           | 0         |           |           | 0         |           |           |           | 0         |           | 2         |           | 0         | 1         |
| Amberfish                  | 5                                       | 4         | 6         | 0         |           |           |           |           |           | 0         |           |           | 1         |           |           |           |           | 0         |           |           |
| Green fish                 | 0                                       | 0         |           |           |           |           |           | 0         |           |           | 0         |           |           | 0         | 0         | 0         | 0         |           | 0         |           |
| Red fish                   | 0                                       | 0         | 0         | 0         | 0         |           |           |           |           | 0         | 0         |           |           |           |           |           |           |           |           |           |
| Stonefish                  | 0                                       | 0         | 0         | 0         | 0         | 0         |           | 0         | 0         |           | 0         | 0         | 0         | 0         | 0         |           |           |           |           |           |
| Long stickyfish            |   |           |           |           |           |           |           |           |           |           |           |           |           |           | 0         |           |           |           |           |           |
| Annual total               | 244                                     | 262       | 283       | 267       | 367       | 286       | 284       | 317       | 356       | 355       | 387       | 329       | 334       | 318       | 361       | 356       | 338       | 314       | 302       | 395       |